

THE HIKERS GUIDE TO PROVINCIAL NATURE RESERVE TRAILS

East London Coast | Groendal | Hluleka | Island | Mkhambathi Ongeluksnek | Thomas Baines | Waters Meeting | Baviaanskloof



Eastern Cape PARKS & TOURISM AGENCY

Yours to Explore



BOOK A STAY:

reservations@ecpta.co.za 043 492 0883/4

- Eastern Cape Tourism
- EC Tourism
- EasternCapeTourism
- Eastern Cape Tourism

visiteasterncape.co.za





Trails

EASY TO MODERATE

All trails

- Demarcated
- Non-guided (field rangers can accompany when available)

Trail 1 Circles the Manager's Office and remains on

1hr **2,5km** the plateau

Trail 2

Crosses to the north of the Buffalo Pass Road

2-3 hrs 6km

Trail 3 A shorter trail covering part of trail 2

30min 1,5km

- 3 easy day walks
- Tree labels and information boards for an educational experience
- Geocache of umtiza listerana in circular trail in the Umtiza Forest
- Picnic area near conservation offices

Wazi says,

Pack a basket and round off your visit with a bite to eat at the picnic area near the nature conservation offices.

LOCATION:

East London Coast Provincial Nature Reserve Banks of the Buffalo River 14km north of East London




GPS CO-ORDINATES: 32°58'43"S I 27°57'28"E

Office 087 286 6516 Central Reservations 043 492 0881 reservations@ecpta.co.za www.visiteasterncape.co.za

- ✓ Samango monkey
- √ Tree dassie
- ✓ Blue duiker
- √ 30-40 Bird species
- ✓ Indigenous forests
- ✓ Umtiza listerana





- 8 hiking trails from easy to strenuous
- 45 428ha of remote and unspoilt rugged terrain
- Third largest proclaimed wilderness in South Africa
- Numerous streams, ravines, deep kloofs and clear pools
- Water-catchment area of the Kwa-zunga River
- Groendal Dam
- Khoi-San paintings in caves and shelters
- Rooikrantz picnic area with short, circular trail

LOCATION:

Groendal Provincial Nature Reserve Within the Groot Winterhoek mountain range 19km from Uitenhage, via Doornhoek Rd 60km from Port Elizabeth via R75, Doornhoek Rd 265km from Knysna, via N2 305km from East London, via N2



GPS CO-ORDINATES: 33°40'37.5"S | 25°12'45.2"E

Office 087 086 2499 Central Reservations 043 492 0881 reservations@ecpta.co.za https://www.visiteasterncape.co.za/parks/groendal/

EASY, MODERATE AND STRENUOUS

Fernkloof

- Self guided
- Unmarked (must) know the area well)

12km

Lowerblinderkloof

- Self guided
- Clearly demarcated

4hrs 16km

- Bushpig
 Self guided
- Clearly demarcated

16km

Elephant Cave • Self guided

- Unmarked (must) know the area well)

16km

Waterkloof

- Self guidedUnmarked (must know the area well)

16km

Upperblinderkloof

- Self guided
- Clearly demarcated
- Overnight

32km

Eel Cave

- Self guided
- Clearly demarcated
- Overnight

32km

Emerald pool

- Self guidedClearly demarcated
- Overnight

32km

- ✓ Bushbuck
- ✓ Mountain reedbuck
- ✓ Duiker
- ✓ Vervet monkey
- ✓ Grey rhebok ✓ Bushpig
- √ 180+ bird species √ 2000+ species of flora
- ✓ Grysbok
- ✓ Leopard
- Mostly fynbos



All trails

- Demarcated
- Volunteering tour guides available

Mafusini Trail

1km

Hluleka River Trail

1km

Fenge Trail

1.5km

Mfeyesele Trail

2km

- 5 easy trails
- 772ha area of coastline
- Range of ecosystems: rocky seashores, golden beaches, lagoons and forests
- Walks along the coastline
- Dolphin and whale watching
- Picnic spots

LOCATION:

Hluleka Provincial Nature Reserve Near Congwane Mtombo and Ndabeni 120km from Port St Johns 87km from Mthatha 310km from Port Shepstone 426km from Durban



GPS CO-ORDINATES: 31°49'S I 29°18'E

Office 087 285 7784

Central Reservations 043 492 0881

reservations@ecpta.co.za

https://www.visiteasterncape.co.za/parks/hluleka/

Mphutshenge Trail

2km



FAUNA & FLORA

- ✓ Bushbuck
- ✓ Spotted genet
- ✓ Burchell's zebra
- ✓ Blue duiker
- ✓ Quinine
- ✓ Coral
- ✓ Stink ebony
- ✓ Natal fig trees

BIRDING

- ✓ African finfoot
- ✓ Ground hornbill
- ✓ Osprey
- ✓ Knysna touraco
- ✓ Green coucal
- ✓ Narina trogon









All trails

• All trails are well-marked and non-guided

Trail 1

900m

Trail 2

975m

Trail 3

3.95km

Trail 4
[Also an easy 1.3km trail to picnic sites with fireplaces]

3.5hrs 7.6km

- 6 easy to moderate trails (include the Bushbuck Hiking Trail)
- Ideal for day trips
- Family friendly trails
- Excellent vantage points with sweeping coastal views
- Easily accessible picnic spots

Trail 5

3.4km

LOCATION:

Island Provincial Nature Reserve 25km from Port Elizabeth 219km from Plettenberg Bay 66km from Jeffrey's Bay

Bushbuck Trail • Requires endurance

 Requires endurance in hot weather

Starts outside main office

6-7 hrs 16km



GPS CO-ORDINATES: 33.9855° S I 25.3697° E

Office 087 086 2498
Central Reservations 043 492 0881
reservations@ecpta.co.za
https://www.nmbt.co.za/listing/island nature reserve.html



- ✓ Blue duiker
- ✓ Bushbuck
- ✓ Vervet monkey
- √ 180+ Bird species
- ✓ Outeniqua yellow-wood
- ✓ White milkwood







- Not clearly demarcated but with signageVolunteering guide/ranger upon request
- at a cost

Gwegwe to Point Beach

Coastal

4km

Horseshoe Falls

4.2km

Mkhambathi Waterfall

5.5km

Vulture Colony

6.5km

Mtentu to Gwegwe

8km

Mtentu to Point

12km

• 6 moderate trails, some along the Mkhambathi River

- 7 720ha reserve with a spectacular 10km long coastline
- Rugged, rocky beaches and calm inlets
- Spectacular waterfall walks including Mkhambathi and Horseshoe Falls
- Canoeing up Mkhambathi River
- Shipwrecks of the Sao Bento (1554) and the Grosvenor (1782)

LOCATION:

Mkhambathi Provincial Nature Reserve Pondoland, near KwaZulu-Natal border 30km from Port Edward 59km from Port St Johns



GPS CO-ORDINATES: 31° 18' 22.4928" S I 29° 59' 5.514" E

Office 087 285 7752 Central Reservations 043 492 0881 reservations@ecpta.co.za https://www.wildcoast.co.za/mkambati/mkambati-nature-reserve



- ✓ Eland
- ✓ Red hartebeest
- ✓ Prolific birdlife
- ✓ Mkhambathi palm
- ✓ Forested ravines









- 5 easy to moderate trails
- 13 000ha reserve with magnificent mountain vistas
- Part of the Maloti-Drakensberg Transfrontier Park
- Marked and unmarked trails
- Horse and mountain bike trails available
- Well-preserved San rock art

LOCATION:

Ongeluksnek Provincial Nature Reserve
On Lesotho border, part of Maloti-Drakensberg Transfrontier Park



GPS CO-ORDINATES: -30°18'44.28 S I 28°43'28.56 E

Office 087 086 2503
Central Reservations 043 492 0881
reservations@ecpta.co.za
https://www.visiteasterncape.co.za/parks/ongeluksnek/

All trails

- Demarcated
- Non-guided, field rangers assist by arrangement

Bushman Caves (Distance from main road)

828m

Waterfall (Distance from main road)

699m

Trig Beacon (Distance from waterfall)

3.4km

Killarney (Distance from Trig Beacon) 3.9km

Vulture Hide (Distance from Killarney)

1.4km



- ✓ Bearded vulture
- ✓ Cape vulture
- ✓ Grey rhebok
- ✓ Common reedbuck
- ✓ Mountain reedbuck
- ✓ black wildebeest
- ✓ Black-backed jackal
- ✓ Plains zebra
- ✓ Chacma baboon
- ✓ Caracal
- ✓ Aardvark
- √ 240+ bird species
- ✓ Globally significant
- ✓ plant biodiversity



EASY TO MODERATE

The Ecology Connection Trail

5km





FAUNA & FLORA

- ✓ Chacma baboon
- ✓ Common eland
- ✓ Greater kudu
- √ 25+ reptile species
- √ 175 bird species
 3 distinct habitats:
- ✓ Grassy fynbos
- ✓ Valley bushveld
- ✓ Afromontane forest

- 1 trail, ideal for educational purposes
- The trail has six section themes
- Caters to school and youth club outings
- Fully equipped environmental education centre (up to 60 learners)
- Settlers Dam activities: bass fishing, sailing, board sailing, canoeing
- Reserve best explored by vehicle (4x4 or 2x4)
- Picnic and braai area

LOCATION:

Thomas Baines Provincial Nature Reserve 12km from Grahamstown 54km from Port Alfred (via R72) 120km from Port Elizabeth




GPS CO-ORDINATES: 33°23 28 S | 26°29 13" E MAIN ENTRANCE GATE: 33.391968 | 26.475608

Office 087 285 7399
Central Reservations 043 492 0881
reservations@ecpta.co.za
https://www.visiteasterncape.co.za/parks/thomas-baines/

Wazi says,

This is a perfect location for a school educational outing.





EASY, MODERATE AND STRENUOUS

All trails

- Well-marked by colour-coded footprints
- Non-guided

Green Trail

3km

Red Trail

3.5km

Orange Trail

5km

Blue Trail

9km

- 4 easy, moderate to strenuous trails
- Reserve accessed from Kowie River at Port Alfred
- Trails can be done separately or as one complete trail
- Kowie River vistas, including 'horseshoe bend'
- Picnic and braai areas

LOCATION:

Waters Meeting Provincial Nature Reserve 4km from Bathurst 36km from Grahamstown 30km from Port Alfred 150km from East London



MAIN ENTRANCE GATE **GPS CO-ORDINATES:** 33.534026 | 26.799919

Office 087 286 6541 Central Reservations 043 492 0881 reservations@ecpta.co.za www.visiteasterncape.co.za



For the more energetic do the complete 20 5km as one trail!

- ✓ Rock dassie
- ✓ Blue duiker
- ✓ Otters
- ✓ Kudu
- ✓ Waterbuck
- ✓ Bushpig
- ✓ Abundant bird species
- ✓ Coastal thicket





An absolute treat, especially during spring, the Leopard Trail should by high on every fit hiker's bucket list.

- 4-day, 60km circular hike
- Strenuous hike including long days and big hills
- 4-12 hikers at a time
- Beautiful and diverse landscape and flora
- Technical rating of trail: Standard trail walking interspersed with rocky or loose terrain and multiple shallow river crossings
- Slackpacking trail
- Overnight accommodation included
- Bookings must be made in advance

LOCATION:

Baviaanskloof World Heritage Site Wilderness Reserve



GPS CO-ORDINATES: 33.4 S I 24.4 E

Office 074 939 4395 reservations@gobaviaans.co.za www.gobaviaans.co.za



STRENUOUS


The Leopard Trail





- ✓ Baboon
- ✓ Leopard
- √ 100+ bird species
- ✓ One or the world's 34 biodiversity hotspots





The word "Camino" means way, or road. For many it has a spiritual connection too. Although there are no churches or places of worship in the Baviaanskloof, this Camino certainly has all the elements to become your own spiritual journey.



- 6 day, 85-95km trail (4 days of hiking plus arrival and departure days)
- North-south route through Baviaanskloof Nature Reserve
- Hiking and horse-riding trail
- 14 participants required (can include up to 6 on horseback)
- Slackpacking trail
- Overnight accommodation included
- Non-circular route starts in Willowmore, ends in Kareedouw [shuttle transfers available]
- Bookings must be made in advance

Baviaans Camino

6-day 95km

LOCATION:

Baviaanskloof Provincial Nature Reserve



GPS CO-ORDINATES: 33.4 S | 24.4 E

Office 073 825 0835 esti.stewart@vodamail.co.za http://www.baviaanscamino.com/



- √ 95 bird species
- ✓ One or the world's 34 biodiversity hotspots